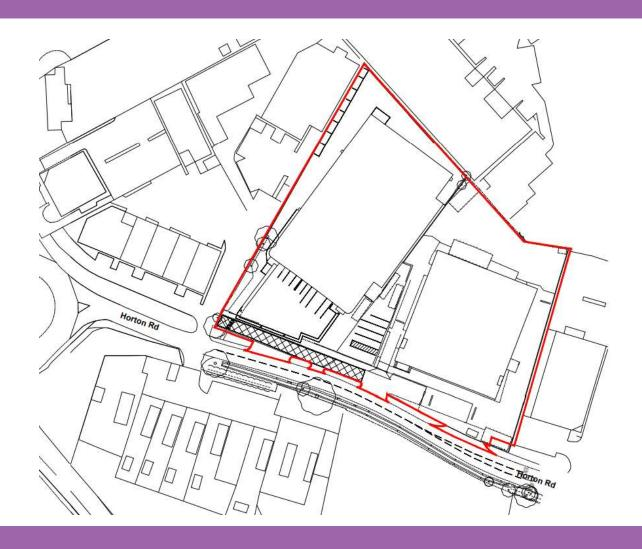
Ref: P/09811/001

# Jupiter House & Valerie House, Horton Road



#### Site Location Plan





#### Aerial View





### West along Horton Road





# West along Horton Road





# West along Horton Road





# East along Horton Road





# East along Horton Road





#### Entrance to Poyle Park Private Estate





# Access Road to Neighbour Businesses (west).





# Rear of Valerie House looking east





#### Rear of Jupiter House looking west





#### Eastern boundary looking south





# Rear boundary to northeast





#### Demolished site






#### Approved Scheme: Proposed Block Plan





#### Approved Scheme: Proposed Elevations (Units 1-3)

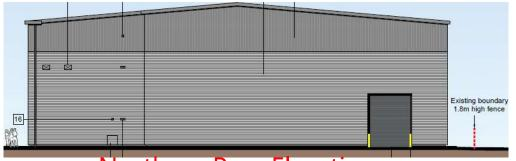


Eastern Side Elevation



Western Side Elevation

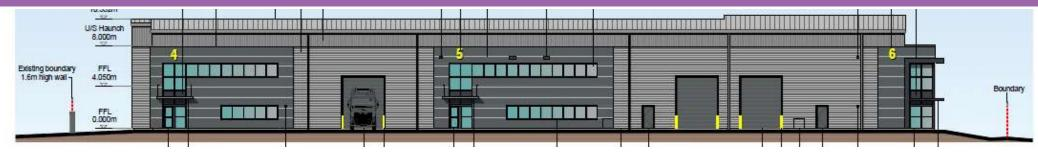




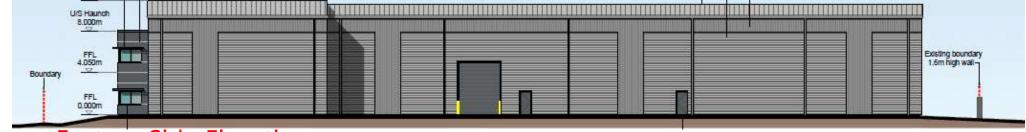
Northern Rear Elevation



# Approved Scheme: Proposed Elevations (Units 4 – 6)



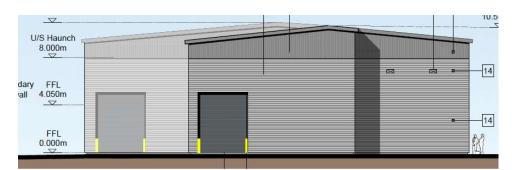




**Eastern Side Elevation** 



Southern Front Elevation



**Northern Rear Elevation** 



# Approved Scheme: Proposed Streetscene Elevation



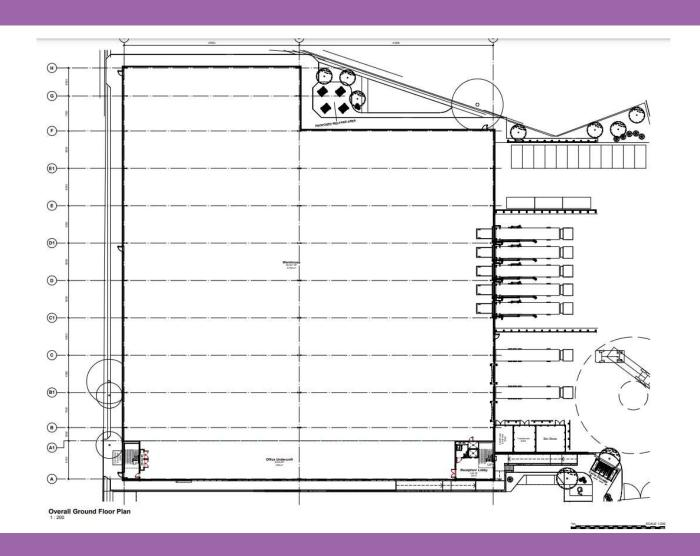


#### Contextual Block Plan






#### Ground Floor Plan



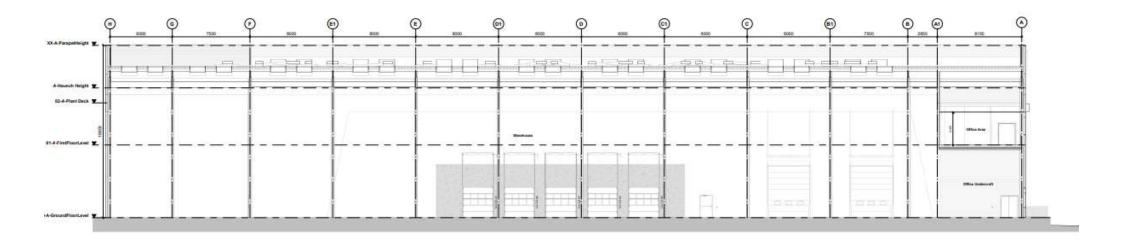


#### Roof Plan



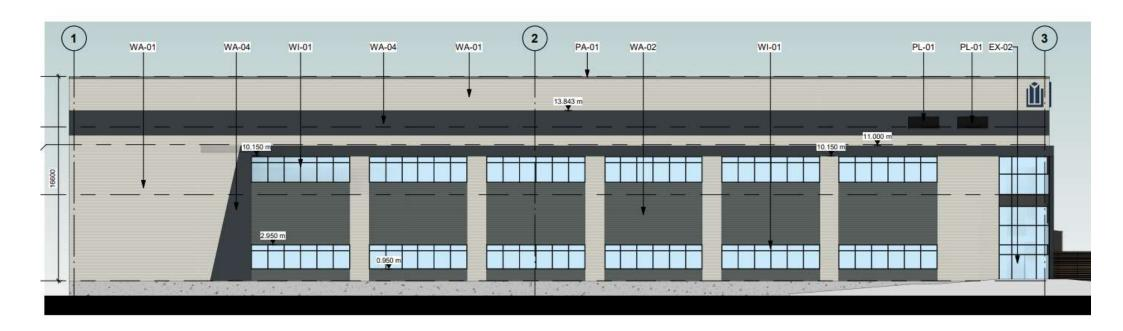


#### Sections



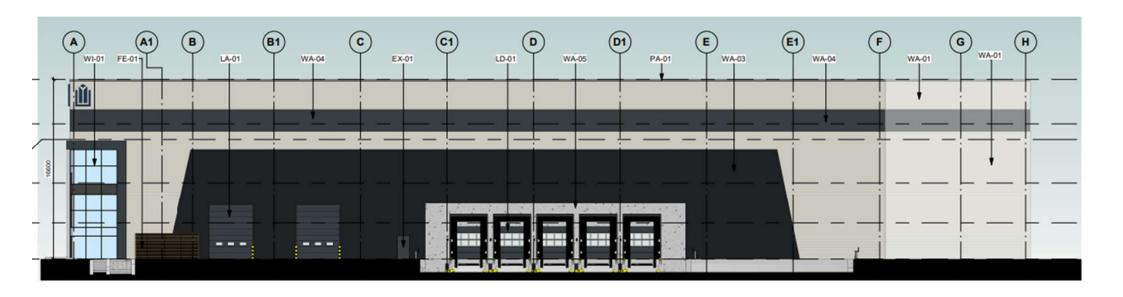


#### Front (South) Elevation



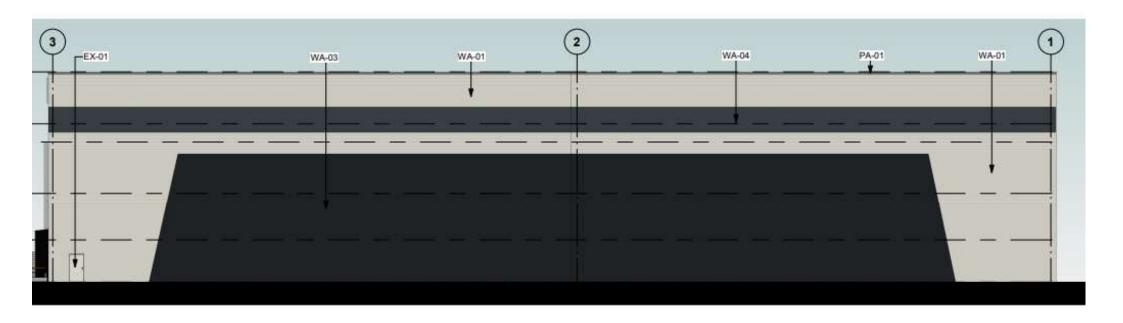


#### Side (East) Elevation



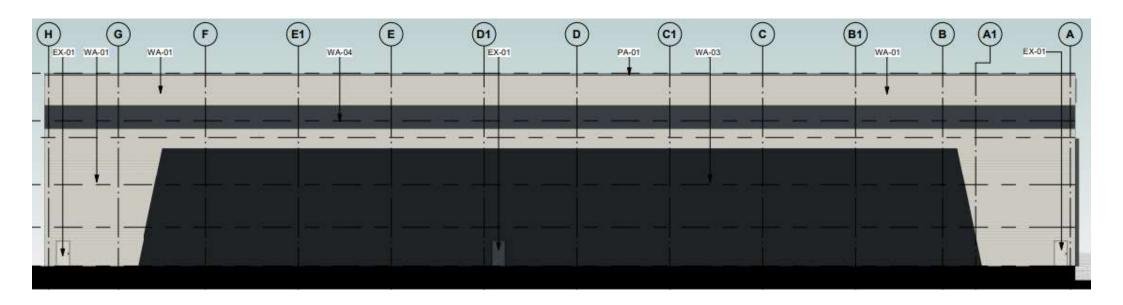


### Rear (North) Elevation





# Side (West) Elevation





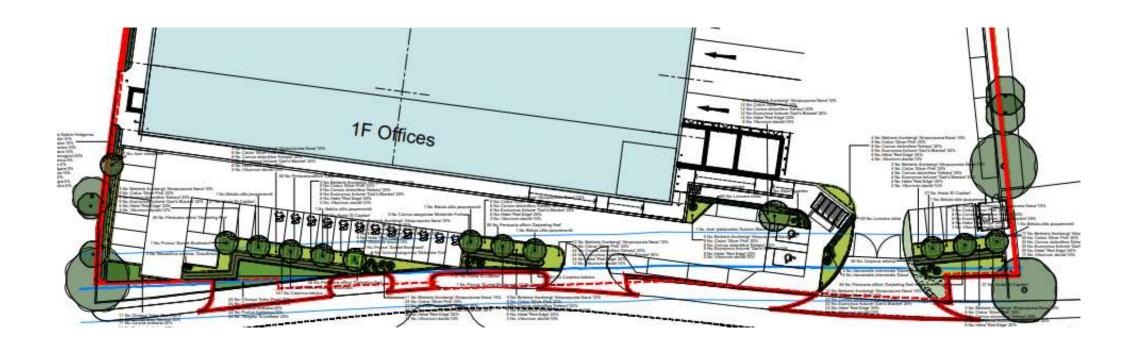
#### External Areas





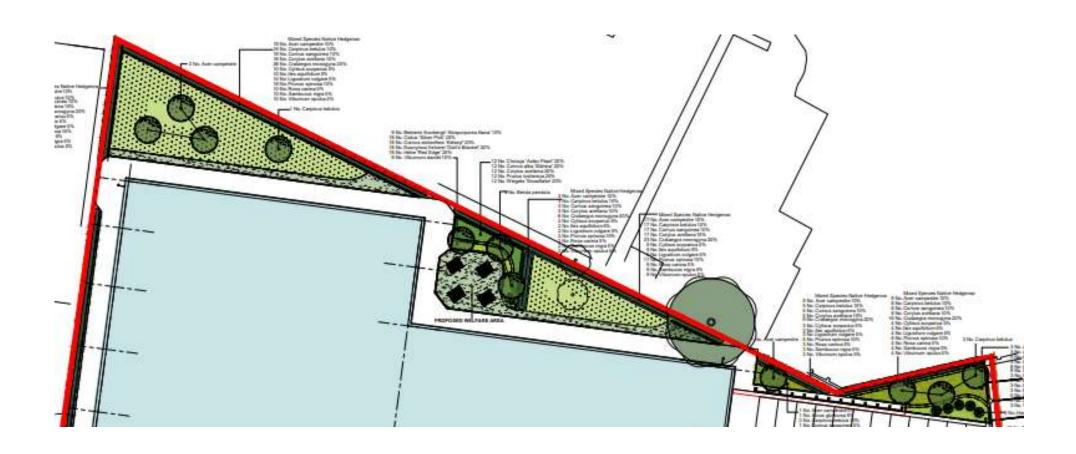


# Landscaping





# Landscaping





# Boundary Treatment





### 3D Visuals





#### 3D Visuals





#### 3D Visuals





# Flood Map



